

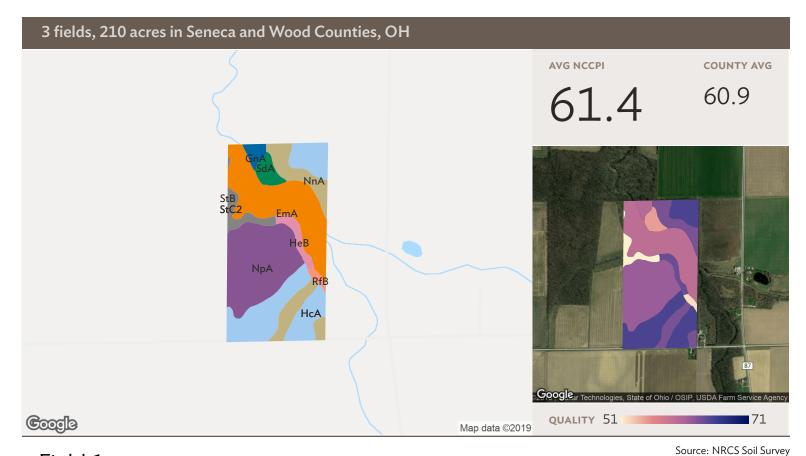
## All fields

	SOIL	SOIL DESCRIPTION	ACRES PERG	CENTAGE OF FIELD	SOIL CLASS	NCCPI
-	НсА	Hoytville silty clay loam, 0 to 1 percent slopes	119.42	56.9%	2	65.3
•	NpA	Nappanee silty clay loam, 0 to 2 percent slopes	21.23	10.1%	3	61.8
	EmA	Eel silt loam, 0 to 2 percent slopes, frequently flooded	19.72	9.4%	2	59.5
•	НсА	Hoytville silty clay loam, 0 to 1 percent slopes	19.25	9.2%	2	65.3
•	NpA	Nappanee silt loam, 0 to 2 percent slopes	11.44	5.4%	3	52.7
-	NnA	Nappanee loam, 0 to 2 percent slopes	9.45	4.5%	3	63.3
-	StC2	St. Clair loam, 6 to 12 percent slopes, eroded	2.89	1.4%	4	46.2
•	SdA	Seward and Ottokee, till substratum, loamy fine sands, 0 to 2 percent slopes	2.29	1.1%	2	54.9
	НеВ	Haskins and Digby, till substratum, fine sandy loams, 2 to 6 percent slopes	2.17	1.0%	2	64.0



3 fields	3 fields, 210 acres in Seneca and Wood Counties, OH							
■ GnA	Genesee silt loam, 0 to 2 percent slopes, frequently flooded	1.49	0.7%	2	60.1			
■ RfB	Rimer and Tedrow, till substratum, loamy fine sands, 2 to 6 percent slopes	0.63	0.3%	2	51.9			
■ StB	St. Clair loam, 2 to 6 percent slopes	0.03	0.0%	3	55.9			
		210.00			63.2			





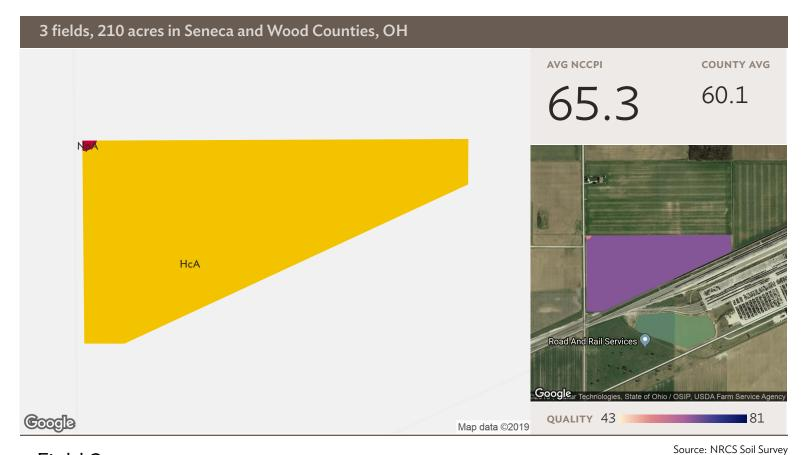
Field 1

	SOIL CODE	SOIL DESCRIPTION	ACRES PERC	CENTAGE OF FIELD	SOIL CLASS	NCCPI
	NpA	Nappanee silty clay loam, 0 to 2 percent slopes	21.23	26.8%	3	61.8
•	EmA	Eel silt loam, 0 to 2 percent slopes, frequently flooded	19.72	24.9%	2	59.5
-	HcA	Hoytville silty clay loam, 0 to 1 percent slopes	19.25	24.3%	2	65.3
	NnA	Nappanee loam, 0 to 2 percent slopes	9.45	11.9%	3	63.3
-	StC2	St. Clair loam, 6 to 12 percent slopes, eroded	2.89	3.7%	4	46.2
•	SdA	Seward and Ottokee, till substratum, loamy fine sands, 0 to 2 percent slopes	2.29	2.9%	2	54.9
•	HeB	Haskins and Digby, till substratum, fine sandy loams, 2 to 6 percent slopes	2.17	2.7%	2	64.0
	GnA	Genesee silt loam, 0 to 2 percent slopes, frequently flooded	1.49	1.9%	2	60.1



3 fields,	3 fields, 210 acres in Seneca and Wood Counties, OH							
■ RfB	Rimer and Tedrow, till substratum, loamy fine sands, 2 to 6 percent slopes	0.63	0.8%	2	51.9			
■ StB	St. Clair loam, 2 to 6 percent slopes	0.03	0.0%	3	55.9			
		79.14			61.4			

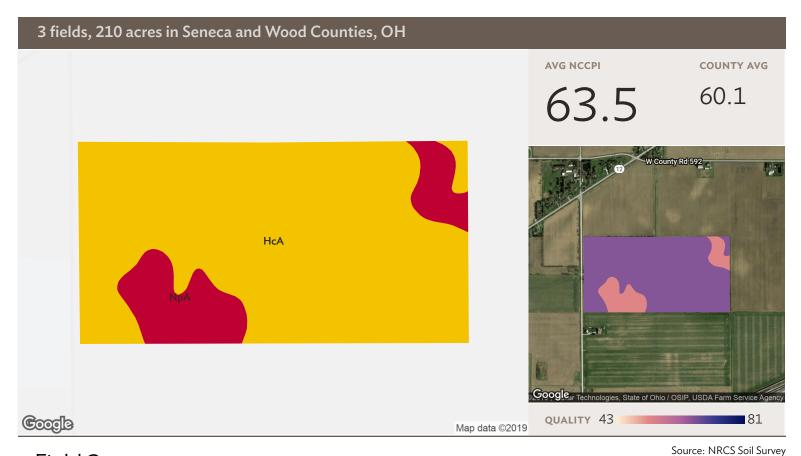




Field 2

SOIL CODE	SOIL DESCRIPTION	ACRES PER	CENTAGE OF FIELD	SOIL CLASS	NCCPI
■ HcA	Hoytville silty clay loam, 0 to 1 percent slopes	51.40	99.6%	2	65.3
■ NpA	Nappanee silt loam, 0 to 2 percent slopes	0.20	0.4%	3	52.7
		51.60			65.3





## Field 3

SOIL	SOIL DESCRIPTION	ACRES PERC	ENTAGE OF FIELD	SOIL CLASS	NCCPI
■ HcA	Hoytville silty clay loam, 0 to 1 percent slopes	68.03	85.8%	2	65.3
■ NpA	Nappanee silt loam, 0 to 2 percent slopes	11.24	14.2%	3	52.7
		79.27			63.5



### 3 fields, 210 acres in Seneca and Wood Counties, OH

# Wood County, OH

FIELD	ACRES	LOCATION	OWNER (LAST UPDATED)	OWNER ADDRESS
1	79.14	3N 12E - 7, 8, 17, 18 APN: N52312180000001000	KIRKVIEW ENTERPRISES LLC (05/15/2018)	1714 PEBBLESTONE DR, FINDLAY, OH 45840

# Seneca County, OH

2	51.60	3N 13E - 33, 34 APN: G25000406000000	KIRKVIEW ENTERPRISES LLC (02/28/2017)	1714 PEBBLESTONE DR, FINDLAY, OH 45840
3	79.27	3N 13E - 33, 34 APN: G25000406040000	KIRKVIEW ENTERPRISES LLC (02/28/2017)	1714 PEBBLESTONE DR, FINDLAY, OH 45840
	210.00			



