SO ACRES LAND | LUXEMBURG, MN REAL ESTATE NOT TONS INC.




Online Land Auction! 69 TILLABLE ACRES

ww.BidRightWay.com

xxx County Road 165, Luxemburg, MN 55389

80 acres, 69 tillable acres of productive crop land. Located West of Marty with road frontage on two sides. One building entitlement. Renters available for investors, or build your own country dream home or hobby farm. Stearns County PID#: 18.09807.0000. AUCTION ENDS: Thur., Nov. 11, at 6:00pm

REGISTER & BID ONLINE AT www.BidRightWay.com



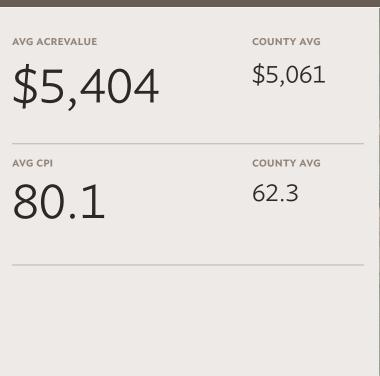
320-274-1341

CURT WEIERS, Broker/Owner/Auctioneer Cell: 763-267-2312 | Email: cweiers@yahoo.com CARRIE NEWHOUSE, Auctioneer Cell: 612-701-7965 | Email: newhousejc@comcast.net 140 W Elm St., Box 157, Annandale, MN 55302

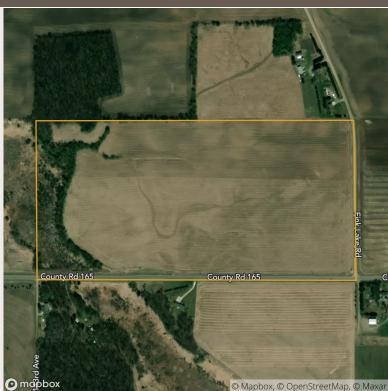
Please see Auction site for full Terms & Conditions. Sale subject to seller's approval. 5% Buyer's Premium. Auctioneer # 86-120.



TOWNSHIP/SECTION 122N 30W - 1, 2, 12



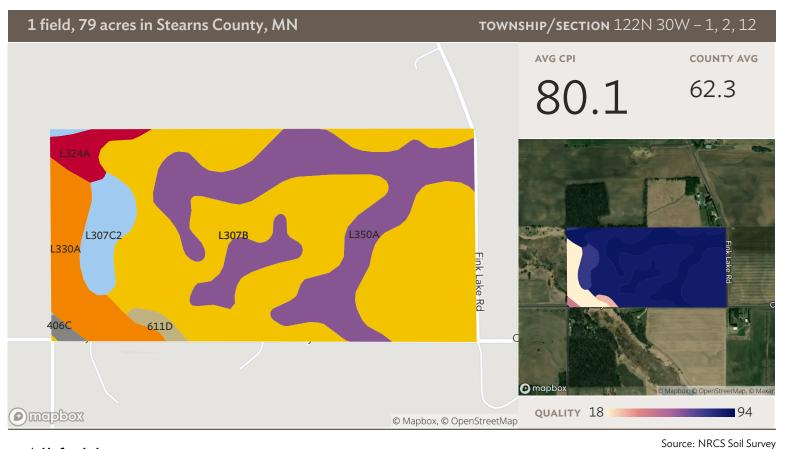
1 field, 79 acres in Stearns County, MN



ECONOMIC ATTRIBUTES Stearns County is a high tax county. This land is in a high livestock demand area. **PHYSICAL ATTRIBUTES** Annual Precipitation: 28.62 inches Annual GDD: 2461

FIELD	ACRES	SLOPE	2019 crops	AVG CPI	avg acrevalue (\$/ac)
	79.36	2.70%	77% Soybeans, 11% Non-Cropland, 5% Corn, 4% Forest, 3% Other	80.1	\$5,404





All fields

79 ac

	SOIL CODE	SOIL DESCRIPTION	ACRES PER	CENTAGE OF FIELD	SOIL CLASS	СРІ
•	L307B	Koronis loam, 2 to 6 percent slopes	43.14	54.4%	2	88.0
	L350A	Marcellon loam, 0 to 3 percent slopes	21.92	27.6%	1	90.0
•	L330A	Muskego, Blue Earth and Houghton soils, lundlake catena, 0 to 1 percent slopes, ponded	6.78	8.5%	8	5.0
	L307C2	2 Koronis loam, 6 to 12 percent slopes, moderately eroded	4.02	5.1%	3	77.0
	L324A	Forestcity, overwash-Forestcity complex, 1 to 4 percent slopes	2.25	2.8%	2	90.0
	611D	Hawick loamy sand, 12 to 40 percent slopes	0.81	1.0%	7	29.0
	406C	Dorset sandy loam, 6 to 12 percent slopes	0.43	0.5%	4	44.0
			79.36			80.1

AcreValue © 2021 Ag-Analytics Technology Company All Right Reserved.

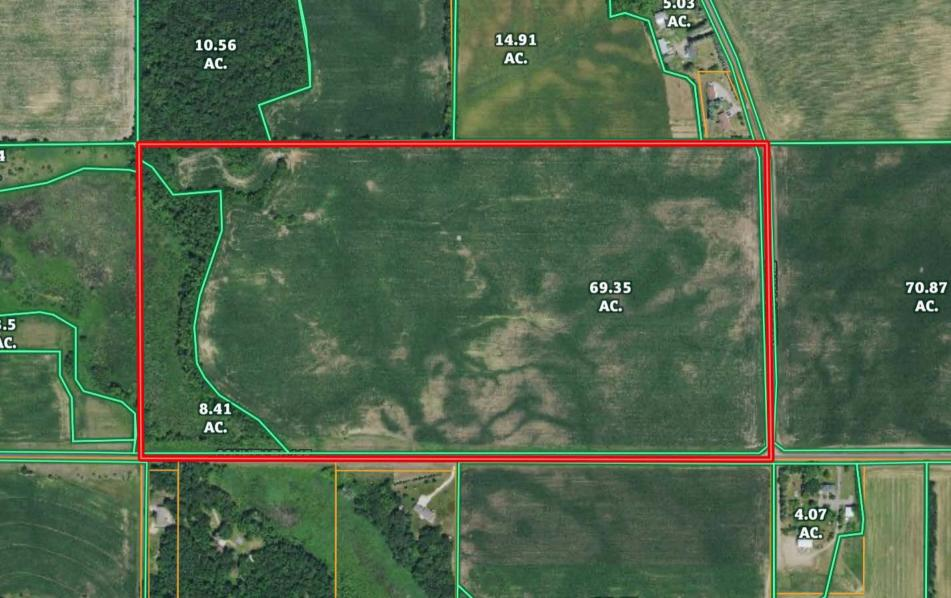
Use of this report is subject to Ag-Analytics Technology Company's Terms of Service. All information is provided without any express or implied warranties of any kind.

Land prices are estimates of valuation and not certified appraised values.



1 field, 79 acres in Stearns County, MN			township/section 122N 30W – 1, 2, 12			
	All fields 79 ac	2019	2018	2017	2016	2015
	 Soybeans 	77.1%	1.9%	0.7%	77.8%	- 2013
	Corn	4.6%	80.7%	81.0%	3.6%	82.6%
County Rd 165	 Non-Cropland 	11.1%	9.0%	9.9%	8.9%	7.5%
	■ Forest	4.3%	6.6%	6.0%	6.8%	7.8%
Mapbox Mapbox OpenStreetMap, O Maxar	 Other 	2.9%	1.7%	2.4%	2.8%	2.1%

Source: NASS Cropland Data Layer



Randy R Schreifels Stearns County Auditor-Treasurer 705 Courthouse Square PO Box728 St Cloud MN 56302-0728 Phone: (320) 656-3870 Fax: (320)656-6621

Stearns County Parcel Information							
Parcel Number	Status	Last Update					
18.09807.0000	Active	10/19/2021 12:55:00 AM					
Current Owner:Property Address:KONZ ANTHONY A & JACQUELINE A018001 COUNTY ROAD 480KIMBALL, MN 55353-94057axing District							
Legal Description							
Section 01 Township 122 Range 030							

Tax Detail			
Operation	Gross Tax	Credit	Net Tax
ISD 0750 ROCORI	\$191.74	\$0.00	\$191.74
LUXEMBURG TWP	\$487.73	\$0.00	\$487.73
REGIONAL RAIL AUTHORITY	\$0.71	\$0.00	\$0.71
SAUK RIVER WD	\$17.61	\$0.00	\$17.61
STEARNS COUNTY	\$848.15	\$0.00	\$848.15
STEARNS COUNTY HRA	\$6.02	\$0.00	\$6.02
Sub Total	\$1,551.96	\$0.00	\$1,551.96
Bond	Gross Tax	Credit	Net Tax
LUXEMBURG TWP	\$112.59	\$0.00	\$112.59
STEARNS COUNTY	\$40.88	\$0.00	\$40.88
Sub Total	\$153.47	\$0.00	\$153.47
Debt	Gross Tax	Credit	Net Tax
ISD 0750 ROCORI	\$282.08	(\$135.51)	\$146.57
Sub Total	\$282.08	(\$135.51)	\$146.57
Total Tax	\$1,987.51	(\$135.51)	\$1,852.00

Other Payment Options

If you are not paying your property taxes online, view the other options available:

Monthly or Quarterly Payment Plans

In Person

Escrow

U.S. Mail

Any payments made after the the due date are considered late and are subject to a penalty.

Other Links

For property value classification information View Stearns County Interactive Map

Stearns County Property Management Portal

Property Tax Refund

Tax In	Tax Installment							
Period	Bill Number	Due Date	Tax Year	Тах	Penalty/Fee	Interest	Total Due	
INST 1	3394582	5/17/2021	2021	\$0.00	\$0.00	\$0.00	\$0.00	
INST 2	3394582	11/15/2021	2021	\$926.00	\$0.00	\$0.00	\$926.00	
	Total Due: \$926.00 \$0.00 \$0.00 \$926.00							

Payment History							
Tax Year	Bill Number	Receipt Number	Amount Paid	Last Paid	Paid By		
2021	3394582	B21.36380	\$926.00	5/13/2021	KONZ ANTHONY A & JACQUELINE A		

If you have any questions or concerns, please call the Treasurer's Office at 320.656.3870, or e-mail taxes@co.stearns.mn.us .

This site is best viewed using Google Chrome, Internet Explorer 11, Mozilla Firefox or Safari.