# LAND AUCTION

75± ACRES - SECTION 35
ROBERTS TOWNSHIP - MARSHALL COUNTY



## Owner: Frieders Trust

Auction Conducted By: Richard A. Olson & Associates, Inc.



531 W Bedford Rd, Morris, IL 60450 (815) 942-4266 Saturday, March 20, 2021 • 10:00 AM

Property General Location: 600 2350 E Rd, Varna, IL

Auction Location: American Legion #440,

115 W. Santa Fe Ave, Toluca, IL

American Legion - West of Main & Santa Fe intersection

www.richardaolson.com

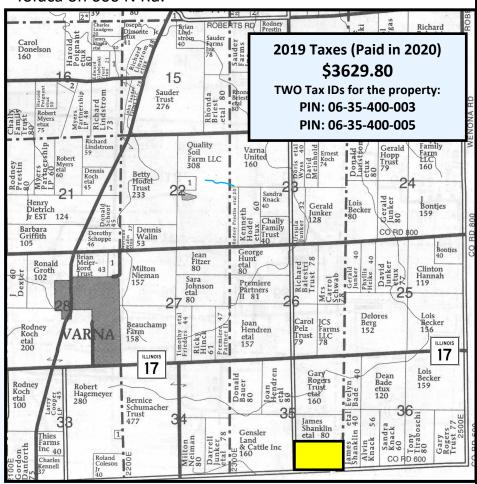


**AUCTION TERMS:** The Seller shall provide a clear title & survey to the Real Estate subject to any and all easements recorded at time of sale. Seller reserves the right to accept or reject any or all bids. The successful bidder will be required to enter into a sales contract on day of sale and deposit \$75,000 earnest money to be held by Seller's Attorney in an escrow account and will be applied to the purchase price. It is **not contingent** on getting financing. Earnest money is non-refundable. Buyer will receive a credit at closing for the 2020 taxes due in 2021. The 2021 Farm Lease is in affect with Buyer receiving 100% of the 2021 Farm Rent and Buyer paying 100% of the 2021 Real Estate Tax due in 2022. Closing on or before April 30, 2021. Optional up to 60-day closing extension is available for 5% APR prorated from the April 30 closing date.

### 75± Acres - Roberts Twp - Marshall Co, IL

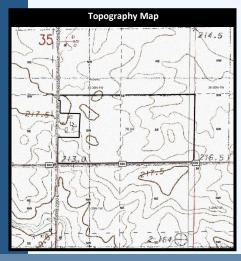
Legal Description: S½ of the SE¼ of SEC 35.

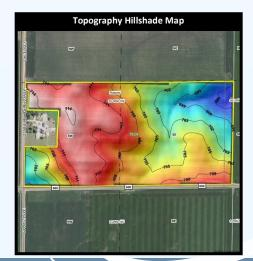
**Farm Location**: Located 2 miles East of Varna on IL-17, then 1 mile South on 2350 E Rd. Or, head 3 miles West of Toluca on 600 N Rd.



©Copyright 2013 Farm and Home Publishers, Inc. Reproduced with Permission







## 1 Tract - 100% Tillable **CPI: 140.8**

Flanagan, Harco and Sable soils.

#### **FSA-156EZ - Farm 4598**

- Cropland: 76.23 Ac

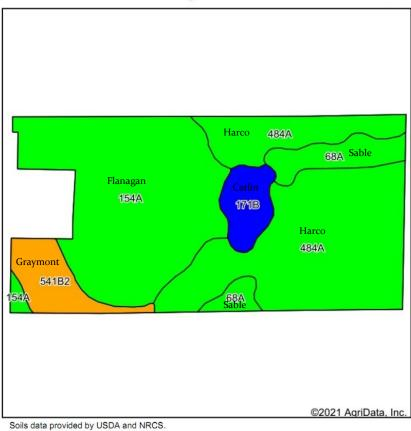
- Effective DCP Cropland: 76.23 Ac

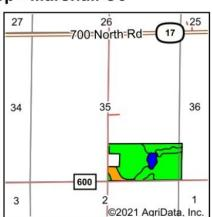
- CRP: 0.00 Ac

- Survey will be available by auction date for exact acres to be offered.



#### Soils Map: 75 Acres - Sec 35 - Roberts Twp - Marshall Co





State: Illinois Marshall County: Location: 35-30N-1W Township: Roberts Acres: 76.04 Date: 2/8/2021







Soils	data	provided	by	USDA ar	ıa	NRCS.

Code	Soil Description	Acres		II. State Productivity Index Legend	Corn Bu/A	Soybeans Bu/A	Wheat Bu/A	Crop productivity index for optimum management
484A	Harco silt loam, 0 to 2 percent slopes	32.03	42.1%		190	61	74	140
154A	Flanagan silt loam, 0 to 2 percent slopes	29.78	39.2%		194	63	77	144
68A	Sable silty clay loam, 0 to 2 percent slopes	5.45	7.2%		192	63	74	143
**541B2	Graymont silty clay loam, 2 to 5 percent slopes, eroded	5.02	6.6%		**174	**54	**67	**127
**171B	Catlin silt loam, 2 to 5 percent slopes	3.76	4.9%		**185	**58	**72	**137
	1			Weighted Average	190.4	61.3	74.6	140.8



Auction, Farm & Real Estate Specialists 531 W Bedford Rd, Morris, IL 60450 815-942-4266 www.richardaolson.com

Stamp

# LAND AUCTION

Address

75 ACRES · 1 TRACT
ALL TILLABLE



Saturday, March 20, 2021 10:00 AM

Auction Location:
American Legion #440
115 W. Santa Fe Ave, Toluca, IL



Download on website: Flyer - Photos - Aerial Maps -Soil Maps - Topography Maps - FSA Info - Tax Info

## 75± ACRES

All Tillable
Section 35
Roberts Township
Marshall Co, IL



www.richardaolson.com