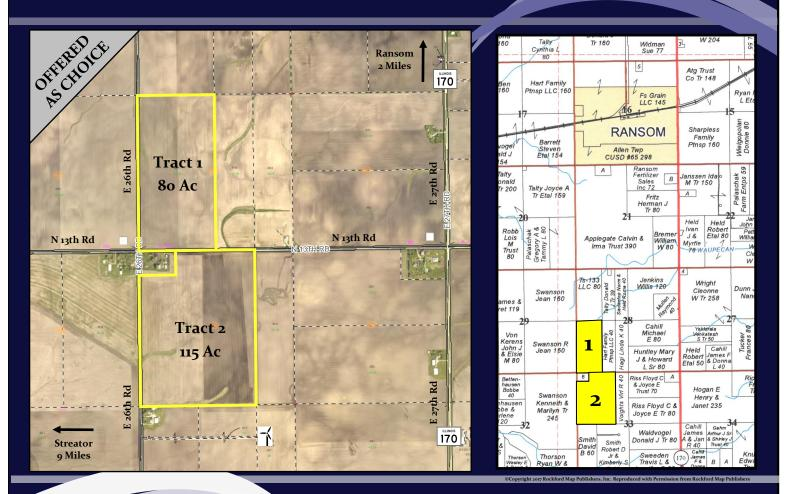
# LAND AUCTION 195 ACRES - 2 TRACTS - SEC 28 & 33 ALLEN TWP - LASALLE CO - ILLINOIS



## Owners: Phyllis Short Trust

Thursday, February 28, 2019 - 10:00 am

Auction Location:

Brookfield Township Hall 2099 E 27th Rd, Seneca, IL 61360 5<sup>1</sup>/<sub>2</sub> miles North of Ransom at the corner of

N 21st Rd (Grand Ridge Rd) & E 27th Rd

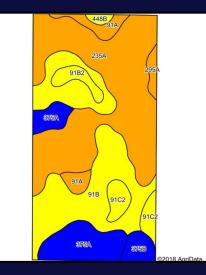
## www.richardaolson.com

Auction Conducted By: Richard A. Olson & Associates, Inc.



531 W Bedford Rd, Morris, IL 60450 (815) 942-4266

Seller's Attorney: Darrell L. Hartweg Hartweg, Turner, Wood & DeVary, P.C. 207 W Jefferson St Ste 400, Bloomington, IL 61701 Phone: (309) 827-0044



Code	Soil Description	Acres	Percent of field	II. State Productivity Index Legend
235A	Bryce silty clay, 0 to 2 percent slopes	34.15	42.7%	
**91B	Swygert silty clay loam, 2 to 4 percent slopes	23.99	30.0%	
375A	Rutland silty clay loam, 0 to 2 percent slopes	9.32	11.6%	
**91C2	Swygert silty clay loam, 4 to 6 percent slopes, eroded	3.47	4.3%	
91A	Swygert silty clay loam, 0 to 2 percent slopes	3.24	4.0%	
**375B	Rutland silty clay loam, 2 to 5 percent slopes	2.25	2.8%	
**91B2	Swygert silty clay loam, 2 to 4 percent slopes, eroded	1.96	2.4%	
295A	Mokena silt loam, 0 to 2 percent slopes	1.06	1.3%	
**448B	Mona silt loam, 2 to 5 percent slopes	0.56	0.7%	

#### **Soil Descriptions**

- Bryce Silty Clay 34.15 Acres
   (PI 121, Corn 162, Soybeans 54, Wheat 64)
- Swygert Silty Clay Loam 32.66 Acres
   (PI 118, Corn 158, Soybeans 52, Wheat 63)
- Rutland Silty Clay Loam 11.57 Acres
   (PI 133, Corn 180, Soybeans 58, Wheat 71)
- Estimated Crop Yields Bu/A: Corn 161.7, Soybeans 53.1, Wheat 64.0
- Overall Crop Productivity Index = 120.7

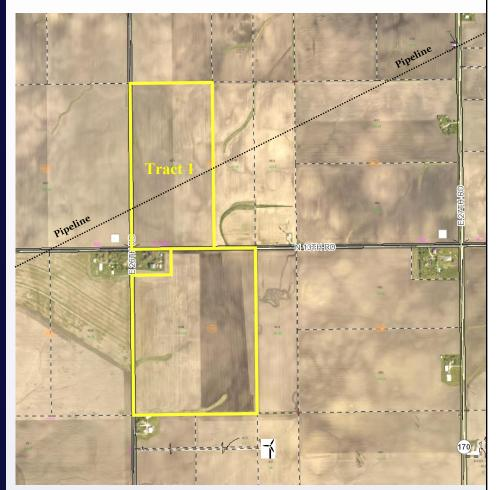
See website for complete soil map & information

AUCTION TERMS: The Seller shall provide a clear title & survey to the Real Estate subject to any and all easements recorded at time of sale. Seller reserves the right to accept or reject any or all bids. The successful bidder will be required to enter into a sales contract on day of sale and deposit **\$50,000 earnest money** (per tract) to be held by Seller's Attorney in an escrow account and will be applied to the purchase price. Buyer will receive a credit at closing for the 2018 taxes due in 2019. The farm lease will be open for the 2019 crop year. **Closing on or before March 29, 2019**.

## TRACT 1 - 80 Acres

Legal Description: W 1/2 of the SW 1/4 of Sec 28

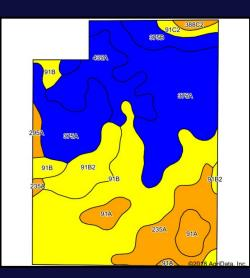
Farm Location: Located 2 miles South of Ransom on IL-170, then 1 mile West on N 13th Rd. Farm is on the NE corner of N 13th & E 26th Rd.



- Offered as "Choice" of Tract 1 or 2
- PIN# 35-28-300-000
- 2017 Taxes = \$1,426.06 (\$17.83/acre)
- All Tillable
- Farm Lease Open for 2019
- Property is subject to a Wind Farm Lease with Avangrid.
- Download the following on website: Flyer - Aerial Maps - Soil Maps - Topography Maps - FSA Info -Tax Info



## www.richardaolson.com



Code	Soil Description	Acres	Percent of field	II. State Productivity Index Legend
375A	Rutland silty clay loam, 0 to 2 percent slopes	36.73	31.9%	
**91B	Swygert silty clay loam, 2 to 4 percent slopes	33.70	29.3%	
235A	Bryce silty clay, 0 to 2 percent slopes	11.54	10.0%	
435A	Streator silty clay loam, 0 to 2 percent slopes	11.24	9.8%	
**91B2	Swygert silty clay loam, 2 to 4 percent slopes, eroded	7.47	6.5%	
91A	Swygert silty clay loam, 0 to 2 percent slopes	5.91	5.1%	
**375B	Rutland silty clay loam, 2 to 5 percent slopes	4.45	3.9%	
**91C2	Swygert silty clay loam, 4 to 6 percent slopes, eroded	1.99	1.7%	
295A	Mokena silt loam, 0 to 2 percent slopes	1.14	1.0%	
**388C2	Wenona silty clay loam, 5 to 10 percent slopes, eroded	0.87	0.8%	

#### **Soil Descriptions**

- Swygert Silty Clay Loam 49.07 Acres
   (PI 118, Corn 158, Soybeans 52, Wheat 63)
- Rutland Silty Clay Loam 41.18 Acres (PI 133, Corn 180, Soybeans 58, Wheat 71)
- Bryce Silty Clay 11.54 Acres
   (PI 121, Corn 162, Soybeans 54, Wheat 64)
- Streator Silty Clay Loam 11.24 Acres
   (PI 131, Corn 177, Soybeans 58, Wheat 69)
- Estimated Crop Yields Bu/A: Corn 166.7, Soybeans 54.3, Wheat 65.9
- Overall Crop Productivity Index = 124.0

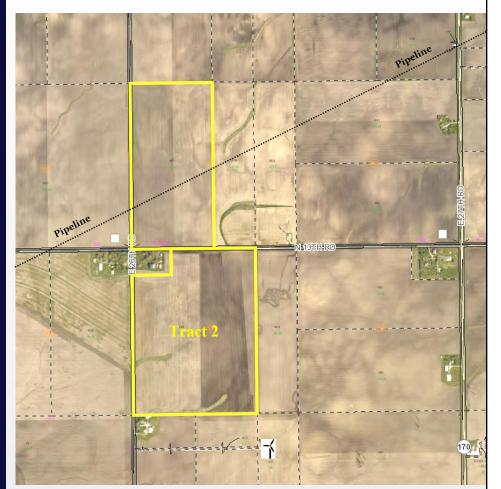
See website for complete soil map & information

AUCTION TERMS: The Seller shall provide a clear title & survey to the Real Estate subject to any and all easements recorded at time of sale. Seller reserves the right to accept or reject any or all bids. The successful bidder will be required to enter into a sales contract on day of sale and deposit **\$50,000 earnest money** (per tract) to be held by Seller's Attorney in an escrow account and will be applied to the purchase price. Buyer will receive a credit at closing for the 2018 taxes due in 2019. The farm lease will be open for the 2019 crop year. **Closing on or before March 29, 2019**.

### TRACT 2 - 115.04 Acres

Legal Description: W 115 Acres of the NW 1/4 of Sec 33

Farm Location: Located 2 miles South of Ransom on IL-170, then 1 mile West on N 13th Rd. Farm is on the SE corner of N 13th & E 26th Rd.



- Offered as "Choice" of Tract 1 or 2
- PIN# 35-33-102-000
- 2017 Taxes = \$2,325.00 (\$20.21/acre)
- All Tillable
- Farm Lease Open for 2019
- Property is subject to a Wind Farm Lease with Avangrid.
- Download the following on website: Flyer - Aerial Maps - Soil Maps -Topography Maps - FSA Info -Tax Info



## www.richardaolson.com



531 W Bedford Rd Morris, IL 60450

# LAND AUCTION 195 ACRES • 2 TRACTS

Auction, Farm & Real Estate Specialists 815-942-4266

www.richardaolson.com

[address label]

## Thursday, Feb 28, 2019 10:00 a.m.



160	Talty Cynthia L 80	Tr 160	Wid	Widman Sue 77		3 W 204	
Ben 160	Hart Family Ptnsp LLC 160	5 T Fs Grain LLC 145			Atg Trust Co Tr 148		Ryan M L Eta
vogel ald J 154	Barrett Steven Etal 154	RANSOM Allen Twp cusp #65 298			Sharpless Family Ptnsp 160		Wielgopolan Donnie 80
Talty Ionald Tr 200	Talty Joyce A Tr Etal 159		A Ransom Fertilizer Sales B Inc 72 Fritz Herman J Tr 80		Janssen M Tr 1 A	50	Farm Entps 59
Robb Lois M Trust 80	Palaschak Gregory A & Tammy L 80	Applegate Calvin & Bremer Ima Trust 390 W 80		Held Held Van Robert J & Etal 80 Myrtle 78-WAUPECA		John I Patte Willian	
lames & ret 119	Swanson Jean 160	T3-133 LLC 80 BE JL I	ES Jen			4 Wright Cleonne W Tr 258	
Von Kerens John J & Elsie M 80	9 Swanson R Jean 160	Hart Family Phnsp LLC 40	Inda K 40 Mice Huntle	Cahill Michael E 80 Huntley Mary J & Howard L Sr 80		tirala atesh r 50 Cahill James F & Donna L 40	
Betten neusen do thausen bbe å Warlyn Tr 20 32 Thorson Weeve E Ryan W &			& Joyc Trust Riss F	Riss Floyd C A & Joyce E Trust 70 Riss Floyd C & Joyce E Tr 80		1	
		Smith David B 60 Jr & Kimber	h Donald	dvogel d J Tr 80 eeden fis L &	Cahill James A & Jan R 40 Cahile James F & Donne	Gahm Arthur J Si & Shirley Trust 40 B A	N

Owner: Phyllis Short Trust 195 ACRES • 2 TRACTS Sections 28 & 33 • Allen Twp

LaSalle County

**Auction Location:** Brookfield Township Hall 2099 E 27th Rd, Seneca, IL 61360

Richard A. Olson & Assoc, Inc 531 W Bedford Rd Morris, IL 60450 815-942-4266

www.richardaolson.com

