BROWN COUNTY FARMLAND AUCTION

CROP - PASTURE - HUNTING - INVESTMENT

629 Acres +/-

TUESDAY, NOVEMBER 21, 2017 - 10:30am

Auction Location: The DEC (Dakota Event Center) - 720 Lamont St. - Aberdeen, SD 57401

Mercier & Ravina Twp. - Brown County, SD - Outstanding opportunity to purchase 629 +/- acres of farm land. Purchaser receives full

possession	n for the 2018 crop year. Excellent hunting a	area for pheasants, waterfowl and deer.
Parcel 1:	NE1/4 of Section 11-T123N-R65W or land acres and balance in roads. 20	f the 5 th P.M., Brown County, SD – 160 acres +/- with 157.95 FSA crop 116 Real estate taxes: \$1,464
	Offered @ 160 Acres x \$	per acre
Parcel 2:	Government Lots 3 and 4 and the S and	1/2NW1/4 of Section 5-T123N-R65W of the 5th P.M., Brown County, SD
	EXCEPT Pettigrew Outlot A, Brown	51/2NE1/4 of Section 5-T123N-R65W of the 5th P.M., Brown County, SD County, SD – 309 Acres +/- with 193.94 FSA Crop land (38.16 tilled, 9 non-crop land (pasture) and the balance slough & roads.
	Offered @ 309 Acres x \$	per acre
Parcel 3:		f the P.M., Brown County, SD – 160 acres +/- with 138.86 FSA crop land ance non-crop land (sloughs) and roads. 2016 real estate taxes: \$1,268
	Offered @ 160 Acres x \$	per acre
Method o	of Sale: Parcels will be offered indivi	dually and not as a combination.

TERMS & CONDITIONS: Successful bidder will deposit 5% irrevocable earnest money down day of sale with balance due in certified funds upon closing, on or before December 28, 2017. Purchaser will receive immediate possession upon closing. Property is selling in "as is" condition and without Purchaser contingency of any kind, have financial arrangements secured prior to bidding. Marketable Title will be conveyed and owner's title insurance will be provided with the cost of the owner's policy shared equally between the Purchaser & Seller. Clark Title Company will be the closing agent and their closing service fee will be split equally between Purchaser and Seller. Seller is responsible for 2017 real estate taxes payable 2018. FSA yields, bases, payments, acres & other information is estimated and not guaranteed and are subject to County Committee Approval. Seller will convey to the Buyer all oil, gas and mineral rights related to the Property. Seller makes no representation, and does not warrant the nature and extent of such interests. The property is sold subject to existing easements, zoning restrictions, reservations or highways of record, if any. Information contained herein is deemed to be correct but is not guaranteed. Verbal announcements made day of sale shall take precedence over promotion advertisements. Thorpe Realty & Auction is representing the Seller exclusively.

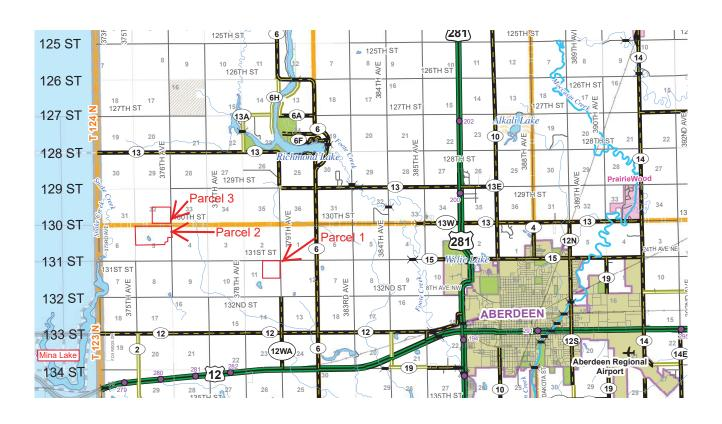


Jim Thorpe **Broker/Auctioneer** 605-216-7776

Peggy Thorpe Broker 605-216-1309

Thorpe Realty & Auction 1002 S Lawson St Aberdeen, SD 57401

Office: 605-225-7776 or 877-607-9871 www.ThorpeRealtyAuction.com





Brown County, South Dakota



Common Land Unit

PLSS

2017 Program Year Map Created April 07, 2017

Cropland
Tract Boundary

Farm **13009**

Wetland Determination Identifiers

Restricted Use

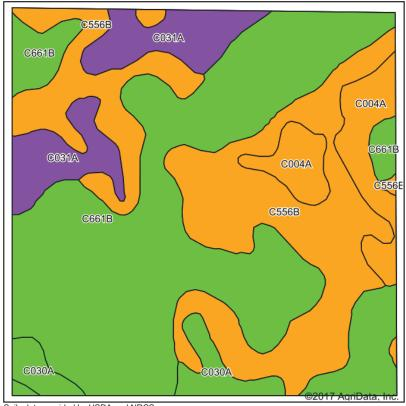
Limited Restrictions

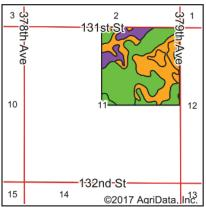
Exempt from Conservation Compliance Provisions

11 -123N -65W

United States Department of Agriculture (USDA) Farm Service Agency (FSA) maps are for FSA Program administration only. This map does not represent a legal survey or reflect actual ownership; rather it depicts the information provided directly from the producer and/or National Agricultural Imagery Program (NAIP) imagery. The producer accepts the data 'as is' and assumes all risks associated with its use. USDA-FSA assumes no responsibility for actual or consequential damage incurred as a result of any user's reliance on this data outside FSA Programs. Wetland identifiers do not represent the size, shape, or specific determination of the area. Refer to your original determination (CPA-026 and attached maps) for exact boundaries and determinations or contact USDA Natural Resources Conservation Service (NRCS).

Soils Map





State: South Dakota

County: Brown

Location: 11-123N-65W

Township: Mercier Acres: 160

Date: 10/6/2017







Soils data provided b	by USDA and NRCS.
-----------------------	-------------------

Area Sv	Area Symbol: SD013, Soil Area Version: 21									
Code	Soil Description	Acres	Percent of field	PI Legend	Non-Irr Class *c	Productivity Index				
C661B	Niobell-Noonan loams, 3 to 6 percent slopes	77.70	48.6%		Ille	60				
C556B	Noonan-Miranda loams, 0 to 6 percent slopes	49.36	30.8%		IVs	42				
C031A	Rimlap-Heil silt loams, 0 to 1 percent slopes	15.05	9.4%		IVw	36				
C004A	Tonka-Rimlap silt loams, 0 to 1 percent slopes	11.54	7.2%		IVw	43				
C030A	Rimlap silt loam, 0 to 1 percent slopes	6.35	4.0%		IVw	51				
	50.6									

^{*}c: Using Capabilities Class Dominant Condition Aggregation Method

Soils data provided by USDA and NRCS.

Tract Number 🦠

Description

: C16, NE 11 123 65

BIA Unit Range Number :

HEL Status

: NHEL: No agricultural commodity planted on undetermined fields

Wetland Status

: Wetland determinations not complete

WL Violations

None

Owners

: SHERYL BAUER, RANDOLPH ALBERT BAUER

Other Producers

	Trect Land Data										
Farm Land	Cropland	DCP Cropland	WBP	WRP.	CRP	GRP	Sugarcane				
157.95	157.95	157.95	0.00	0.00	0.00	0.00	0.00				

SOUTH DAKOTA

BROWN

Form: FSA-156EZ

United States Department of Agriculture

Farm Service Agency

Abbreviated 156 Farm Record

FARM: 13009

Prepared: Sep 27, 2017

Crop Year: 2018

Tract 2014 Continued ...

State Conservation	Other Conservation	Effective DCP Cropland	Double Cropped	MPL	EWP	DCP Ag. Related Activity
0.00	0.00	157,95	0.00	0.00	0.00	0.00

		DCP Crop Data		
Crop Name	Base Acres	CCC-505 CRP Reduction Acres	CTAP Yield	PLC:Yield
Wheat	20.54	0.00	0	42
Corn	74.21	0.00	0	142
Soybeans	19.70	0.00	0	36

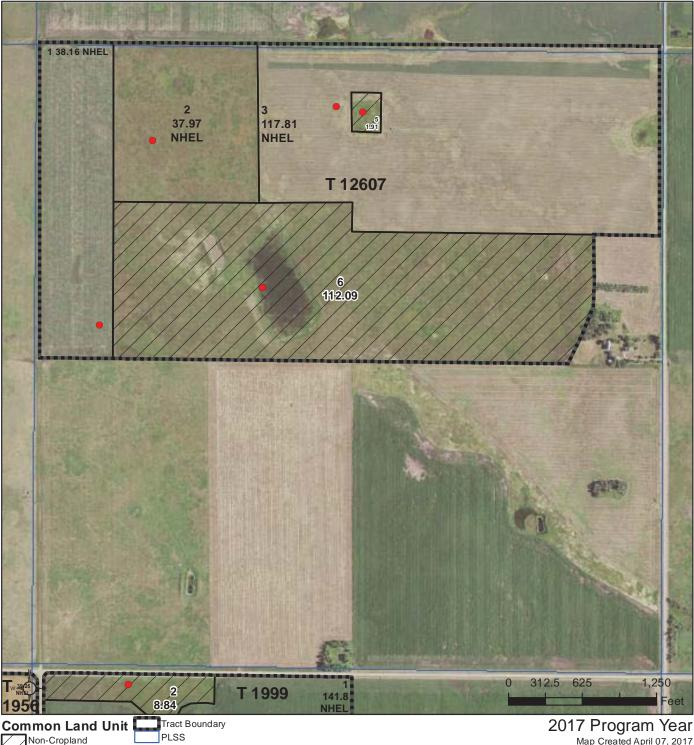
TOTAL

114.45

0.00



Brown County, South Dakota



Cropland Wetland Determination Identifiers

Restricted Use

Limited Restrictions

Exempt from Conservation Compliance Provisions

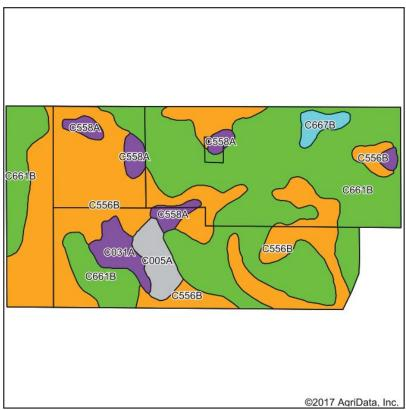
2017 Program Year Map Created April 07, 2017

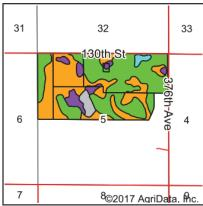
Farm **13009**

5 -123N -65W

United States Department of Agriculture (USDA) Farm Service Agency (FSA) maps are for FSA Program administration only. This map does not represent a legal survey or reflect actual ownership; rather it depicts the information provided directly from the producer and/or National Agricultural Imagery Program (NAIP) imagery. The producer accepts the data 'as is' and assumes all risks associated with its use. USDA-FSA assumes no responsibility for actual or consequential damage incurred as a result of any user's reliance on this data outside FSA Programs. Wetland identifiers do not represent the size, shape, or specific determination of the area. Refer to your original determination (CPA-026 and attached maps) for exact boundaries and determinations or contact USDA Natural Resources Conservation Service (NRCS).

Soils Map





State: South Dakota

County: Brown
Location: 5-123N-65W
Township: Mercier
Acres: 307.94
Date: 10/6/2017







Soils data provided by USDA and NRCS.

A = = = C :	rea Symbol: SD013, Soil Area Version: 21									
Code	Soil Description	Acres	Percent of field	PI Legend	Non-Irr Class *c	Productivity Index				
C661B	Niobell-Noonan loams, 3 to 6 percent slopes	154.50			Ille	60				
C556B	Noonan-Miranda loams, 0 to 6 percent slopes	119.84	38.9%		IVs	42				
C558A	Miranda-Heil complex, 0 to 3 percent slopes	10.88	3.5%		VIs	31				
C031A	Rimlap-Heil silt loams, 0 to 1 percent slopes	9.36	3.0%		IVw	36				
C005A	Southam silty clay loam, 0 to 1 percent slopes	9.07	2.9%		VIIIw	5				
C667B	Williams-Niobell loams, 3 to 6 percent slopes	4.29	1.4%		lle	77				
	Weighted Average									

^{*}c: Using Capabilities Class Dominant Condition Aggregation Method

Soils data provided by USDA and NRCS.

Tract Number 12607

Description

: N5 5 123 65 (EX SENE 17 A)

BIA Unit Range Number :

HEL Status

: NHEL: No agricultural commodity planted on undetermined fields

Wetland Status

: Wetland determinations not complete

WL Violations

: None

Owners

: SHERYL BAUER, RANDOLPH ALBERT BAUER

SOUTH DAKOTA

Form: FSA-156EZ

BROWN

USDA United States Department of Agriculture

Farm Service Agency

FARM: 13009

Prepared: Sep 27, 2017

Crop Year: 2018

Abbreviated 156 Farm Record

Tract 12607 Continued ...

Other Producers

			Tract Land Da	a.			
Farm Land	Cropland	DCP Cropland	WBP	WRP ·	CRP	GRP	Sugarcane
307.94	193.94	193,94	0.00	0.00	0.00	0.00	0.00
State Conservation	Other Conservation	Effective DCP Cropland	Double Cropped	MPL	EWP	DCP Ag. Related Activit	
0.00	0.00	193.94	0.00	0.00	0.00		0.00

		DCP Grop Data		
Grop Name	Base Acres	GCG-505 CRP Reduction Acres	CTAP Yield	PLC Yield
Wheat	25.21	0.00	0	42
Corn	91.07	0.00	0	142
Soybeans	24.17	0.00	0 .	36

TOTAL

140.45

0.00

NOTES

The U.S. Department of Agriculture (USDA) prohibits discrimination against its customers, employees, and applicants for employment on the basic of race, color, national origin, age, disability, sex, gander identity, religion, reprised, and where applicable, positival beliefs, mantal status, terminal or perental status, sexual orientation, or all or part of an individuals income is derived from any public assistance program, or protocted genetic information in employment or in any program or activity conducted or funded by the Department, (Not as prohibited bases will apply to all programs and/or employment activities.) Persons with disabilities, who wish to five a program complaint, with the to the address below or it you traquire afternative means for communication for program information (e.g., Broille, large print, audiotepe, etc.) please contact USDA's TARGET Center at (202) 720-2600 (voice and TDD). Individuals who are deal, hard of hearing, or have speech disabilities and wish to file allows an EED or program for the program in force.

Service at (800) 877-8339 or 1800) 845-6138 in the contact of the program force of the program in force of the program in force of the program of the program force of th

- : 31.5



Brown County, South Dakota



Common Land Unit

Tract Boundary
PLSS

2017 Program Year Map Created April 07, 2017

Farm 13010

Wetland Determination Identifiers

Restricted Use

Cropland

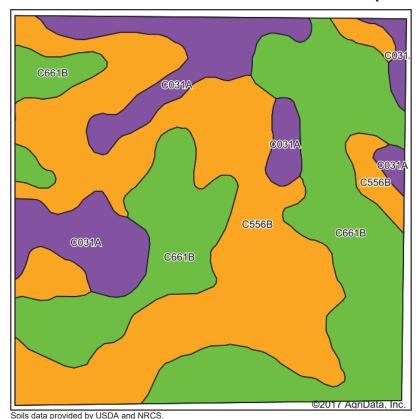
Limited Restrictions

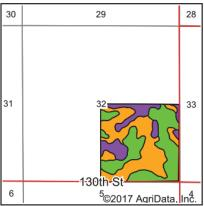
Exempt from Conservation Compliance Provisions

32 -124N -65W

United States Department of Agriculture (USDA) Farm Service Agency (FSA) maps are for FSA Program administration only. This map does not represent a legal survey or reflect actual ownership; rather it depicts the information provided directly from the producer and/or National Agricultural Imagery Program (NAIP) imagery. The producer accepts the data 'as is' and assumes all risks associated with its use. USDA-FSA assumes no responsibility for actual or consequential damage incurred as a result of any user's reliance on this data outside FSA Programs. Wetland identifiers do not represent the size, shape, or specific determination of the area. Refer to your original determination (CPA-026 and attached maps) for exact boundaries and determinations or contact USDA Natural Resources Conservation Service (NRCS).

Soils Map





State: South Dakota

County: Brown

Location: **32-124N-65W**

Township: Ravinia
Acres: 160

Date: 10/6/2017







	 	 	-,	 	 	
Г						
ı						

Area Sy	Area Symbol: SD013, Soil Area Version: 21									
Code	Soil Description	Acres	Percent of field	PI Legend	Non-Irr Class *c	Productivity Index				
C556B	Noonan-Miranda loams, 0 to 6 percent slopes	68.45	42.8%		IVs	42				
C661B	Niobell-Noonan loams, 3 to 6 percent slopes	65.08	40.7%		Ille	60				
C031A	Rimlap-Heil silt loams, 0 to 1 percent slopes	26.47	16.5%		IVw	36				
				·	Weighted Average	48.3				

^{*}c: Using Capabilities Class Dominant Condition Aggregation Method

Soils data provided by USDA and NRCS.

SOUTH DAKOTA

BROWN

United States Department of Agriculture Farm Service Agency

FARM: 13010 **Prepared:** Sep 27, 2017

Crop Year: 2018

Form: FSA-156EZ

See Page 2 for non-discriminatory Statements.

Abbreviated 156 Farm Record

Operator Name Farms Associated with Operator: **CRP Contract Number(s)**

	Farm Land Data									
Farmland	Cropland	DCP Cropland	WBP	WRP	CRP	GRP	Sugarcane	Farm Status	Number Of Tracts	
157.04	138.86	138.86	0.00	0.00	0.00	0.00	0.00	Active	1	
State Conservation	Other Conservation	Effective DCP Cropland	Double Cropped		MPL	Acre Election	EWP	DCP Ag. Rela	ated Activity	
0.00	0.00	138.86	0.00		0.00		0.00	0.0	00	

Crop Election Choice				
ARC Individual	ARC County	Price Loss Coverage		
None	WHEAT, CORN, SOYBN	None		

DCP Crop Data					
Crop Name	Base Acres	CCC-505 CRP Reduction Acres	CTAP Yield	PLC Yield	HIP
Wheat	18.05	0.00	0	42	
Corn	65.20	0.00	0	142	
Soybeans	17.30	0.00	0	36	

TOTAL 100.55 0.00

NOTES

Tract Number : 1996

SE 32 124 65 Description

BIA Unit Range Number :

HEL Status : NHEL: No agricultural commodity planted on undetermined fields

Wetland Status : Wetland determinations not complete

WL Violations None

Owners

: None Other Producers

Tract Land Data							
Farm Land	Cropland	DCP Cropland	WBP	WRP	CRP	GRP	Sugarcane
157.04	138.86	138.86	0.00	0.00	0.00	0.00	0.00
State Conservation	Other Conservation	Effective DCP Cropland	Double Cropped	MPL	EWP	DCP Ag. Related Activity	
0.00	0.00	138.86	0.00	0.00	0.00	0.0	00

DCP Crop Data				
Crop Name	Base Acres	CCC-505 CRP Reduction Acres	CTAP Yield	PLC Yield
Wheat	18.05	0.00	0	42
Corn	65.20	0.00	0	142
Soybeans	17.30	0.00	0	36

TOTAL 100.55 0.00